



Intersection of West Highland Creek Trail and the Finch Hydro Corridor

Steeles Ave E

||<u>=</u>||

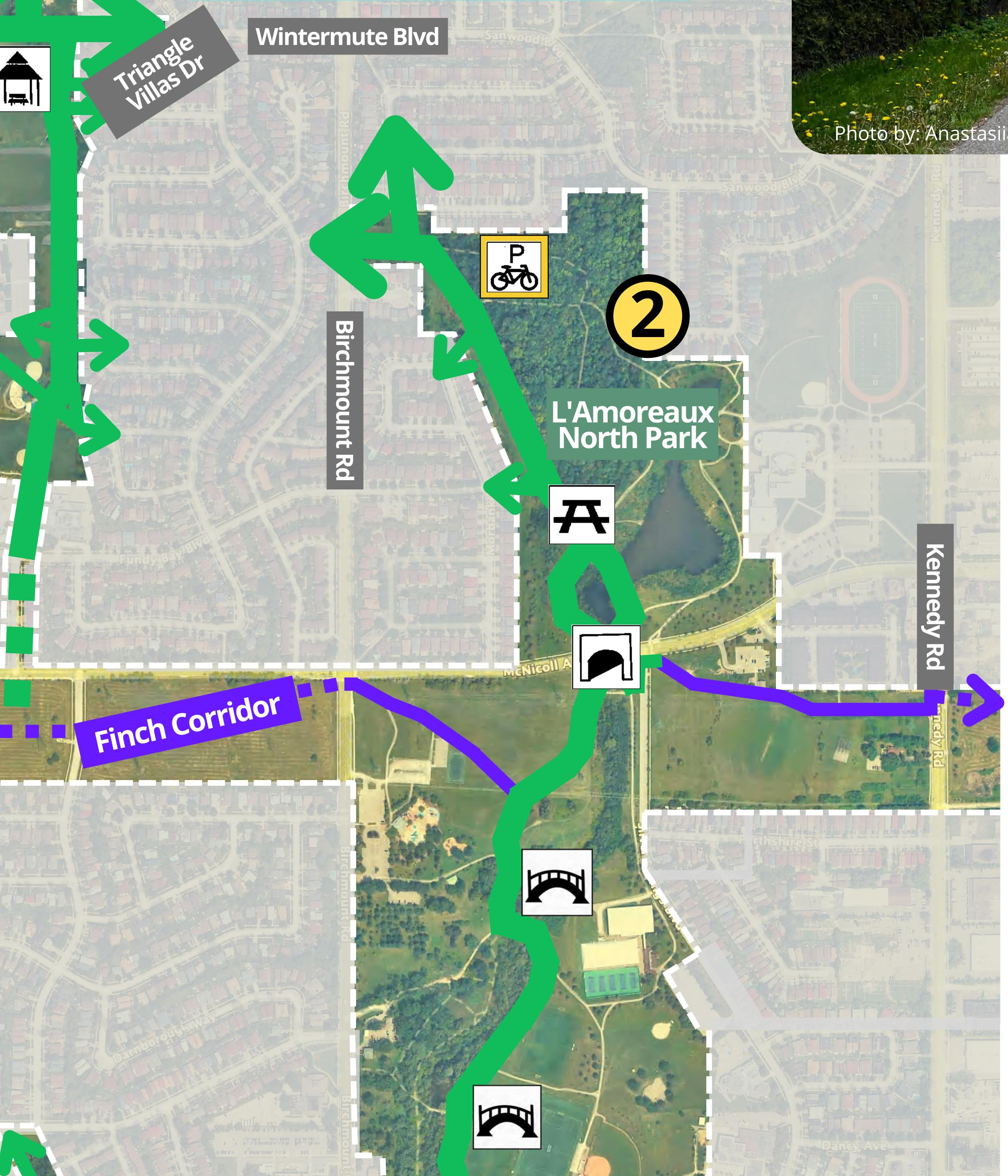
The West Highland Creek Greenway

Taylor Massey **Čreek Trail**

McNicoll Ave




To learn more, check out the West Highland Creek Route Profile and look for this number in the key maps.







L'Amoreaux North Park

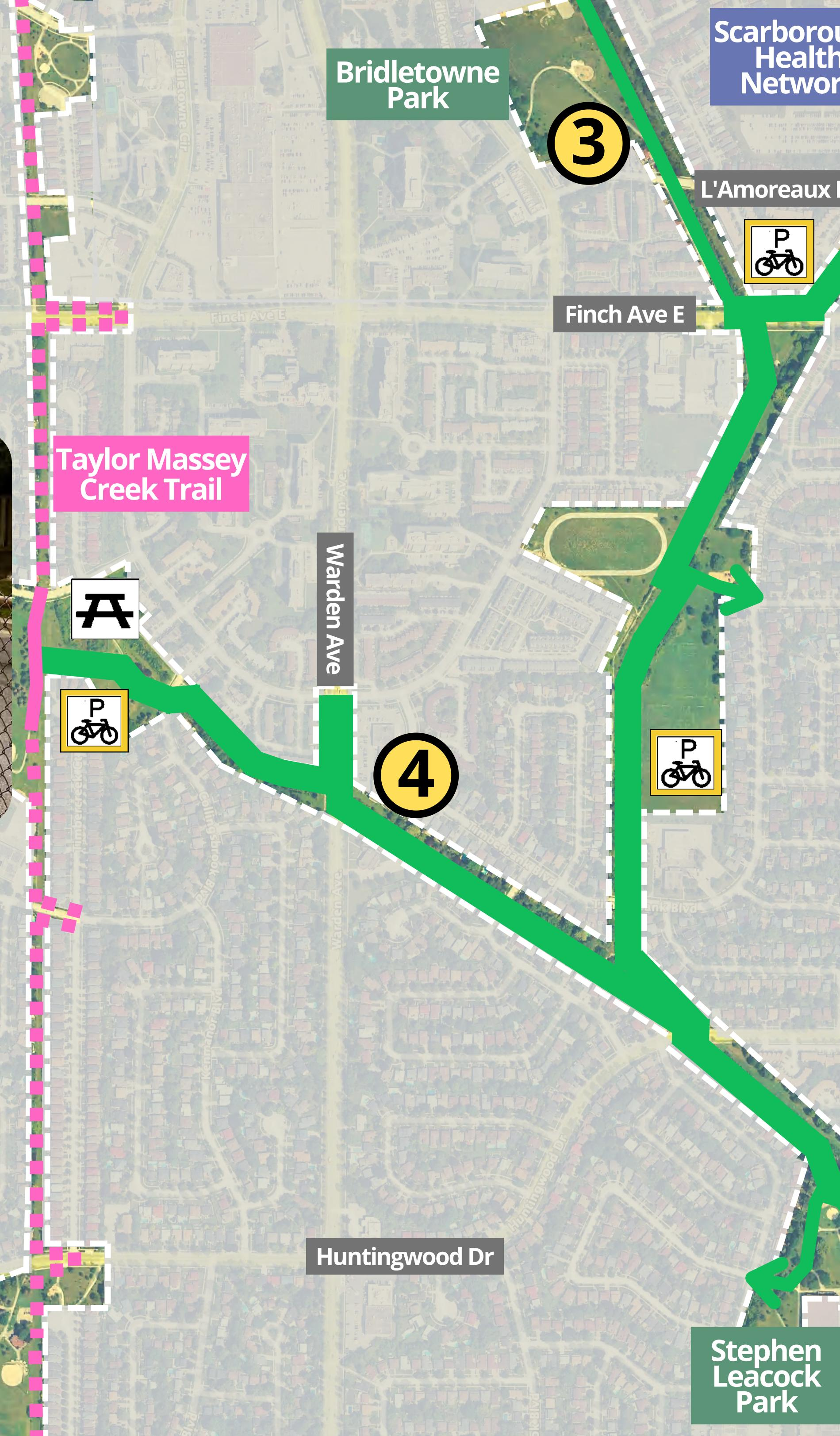


Intersection of West Highland Creek Trail and L'Amoreaux Dr

DID YOU KNOW?

Highland Creek is the most urbanized watershed in the Toronto region. Only about 6% of the watershed's total area is forested.

10.



Scarborough Health Network

L'Amoreaux Dr

Birchmount Rd


188. 100

nastasiia Ostrovskaia

Tam O'Shanter Golf Course



Ron Watson Park



Trail near Bridletowne Park



Stephen Leacock Park

Continue on next page





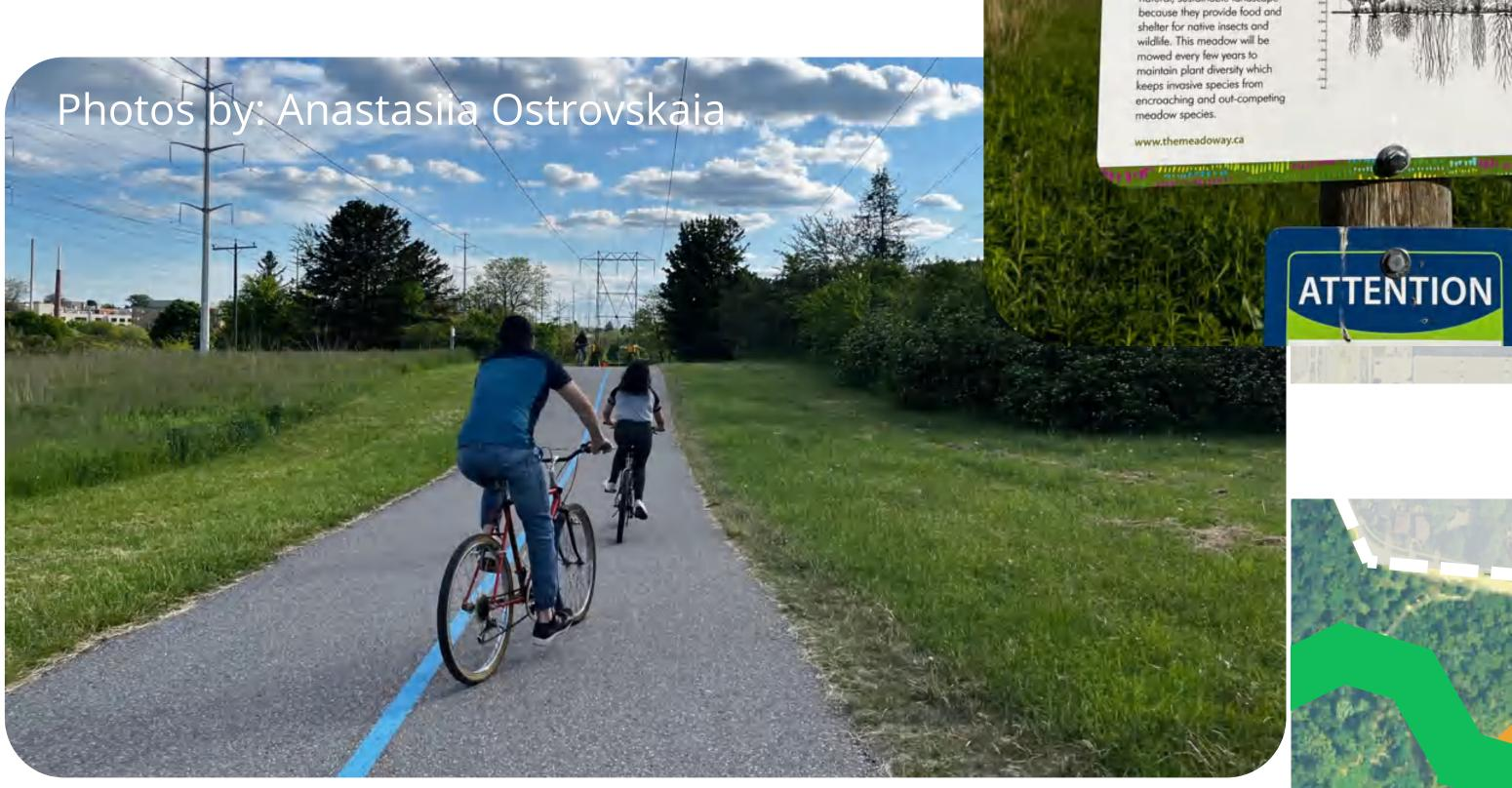
south of Sheppard Ave E

Channelized creek runs past Midland station




Photo by: Anastasiia Ostrovskaia

The trail approaching the Meadoway from the north



Completed section of the Meadoway

Taber Hill, a Wendat burial mound discovered in 1956, is located just northeast of Thomson Memorial Park. It is believed to be the only First Nations ossuary protected as a cemetery in Canada.



Ellesmere Rd

Brimle




0

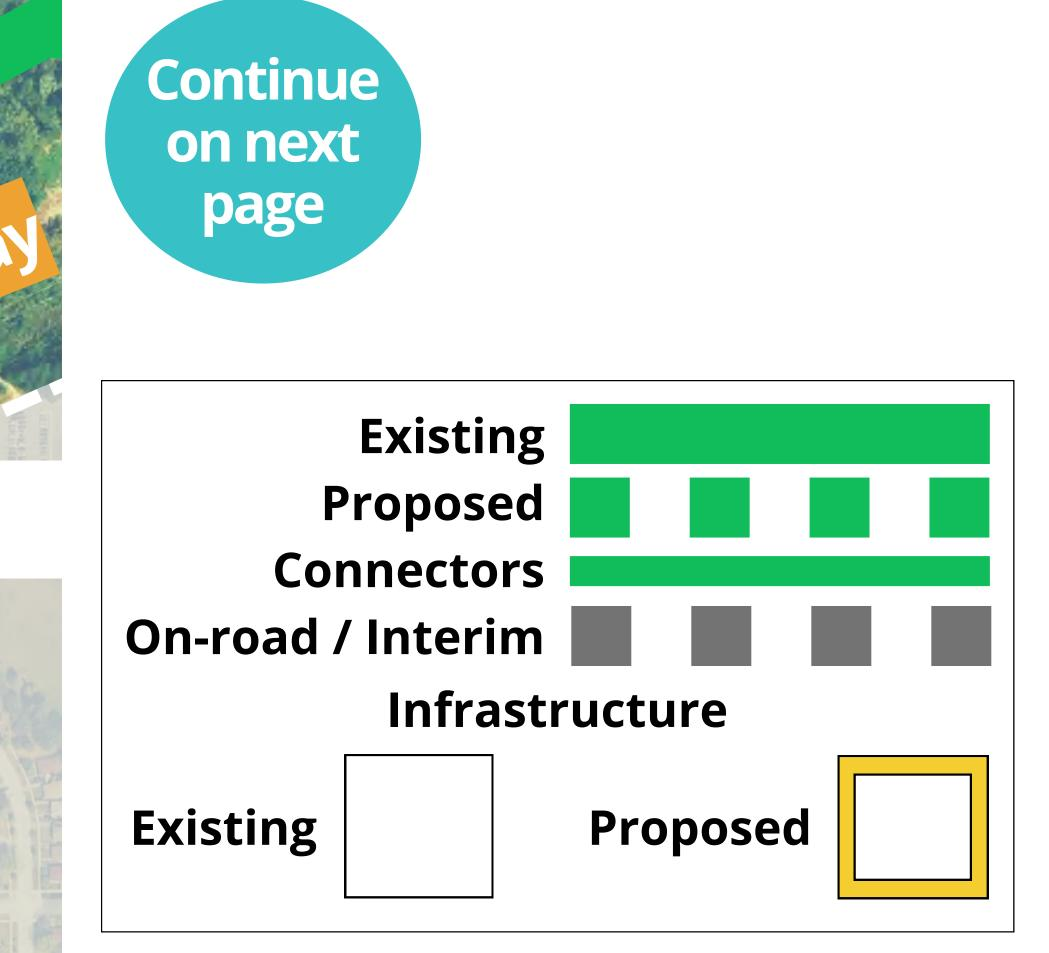
DID YOU KNOW?

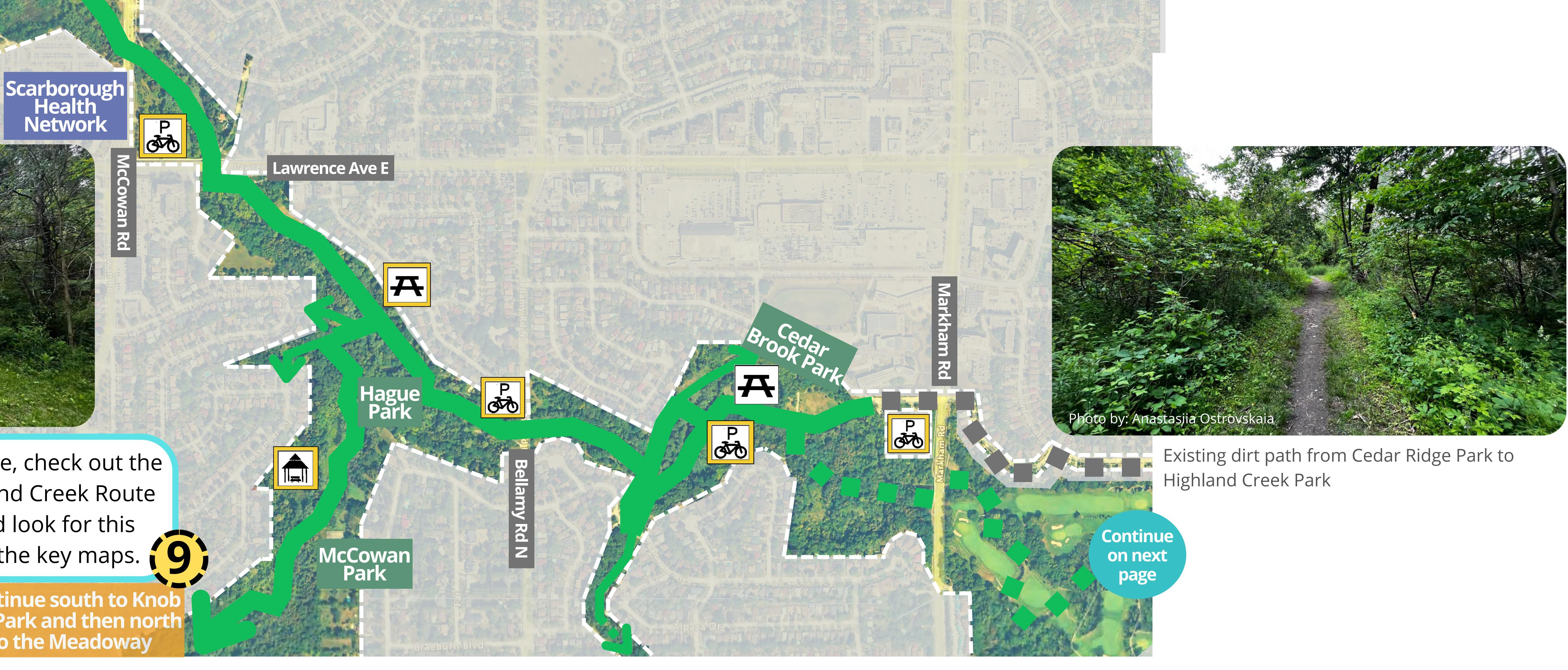
Thomson Memorial Park

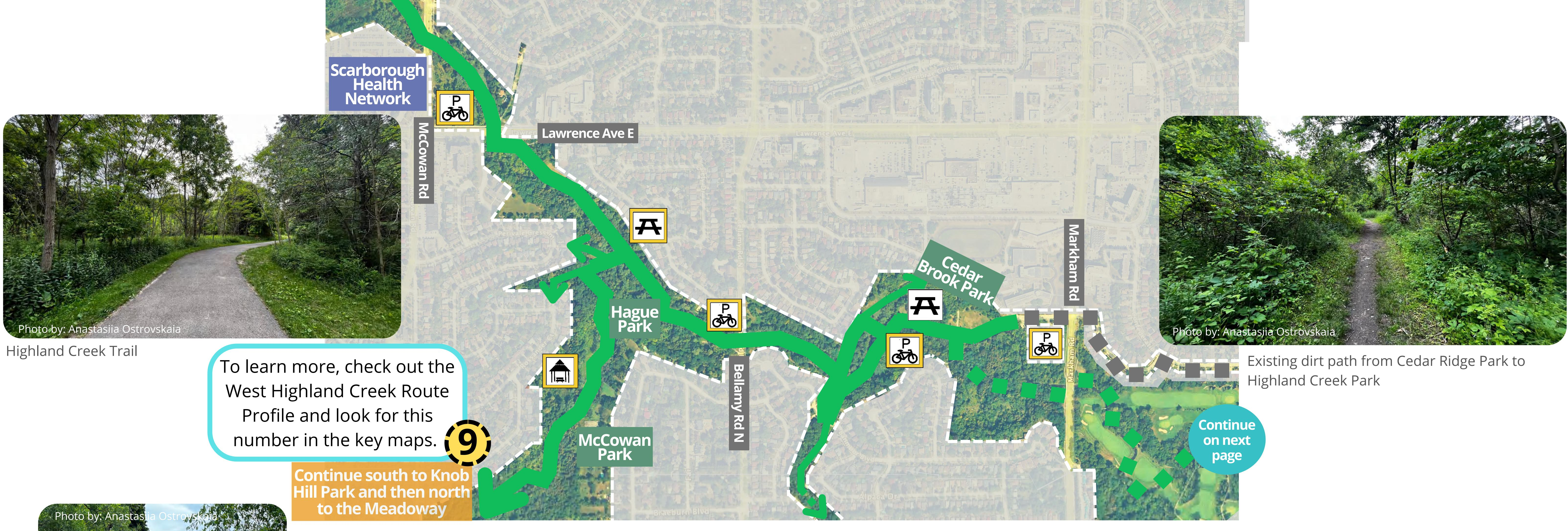
T




Bridge crossing West Highland Creek just north of the Meadoway









Pedestrian bridge to Greenvale Park



Highland Creek east of the Scarborough Golf

Map layout by: Allison Oki Satellite images from: Google Earth