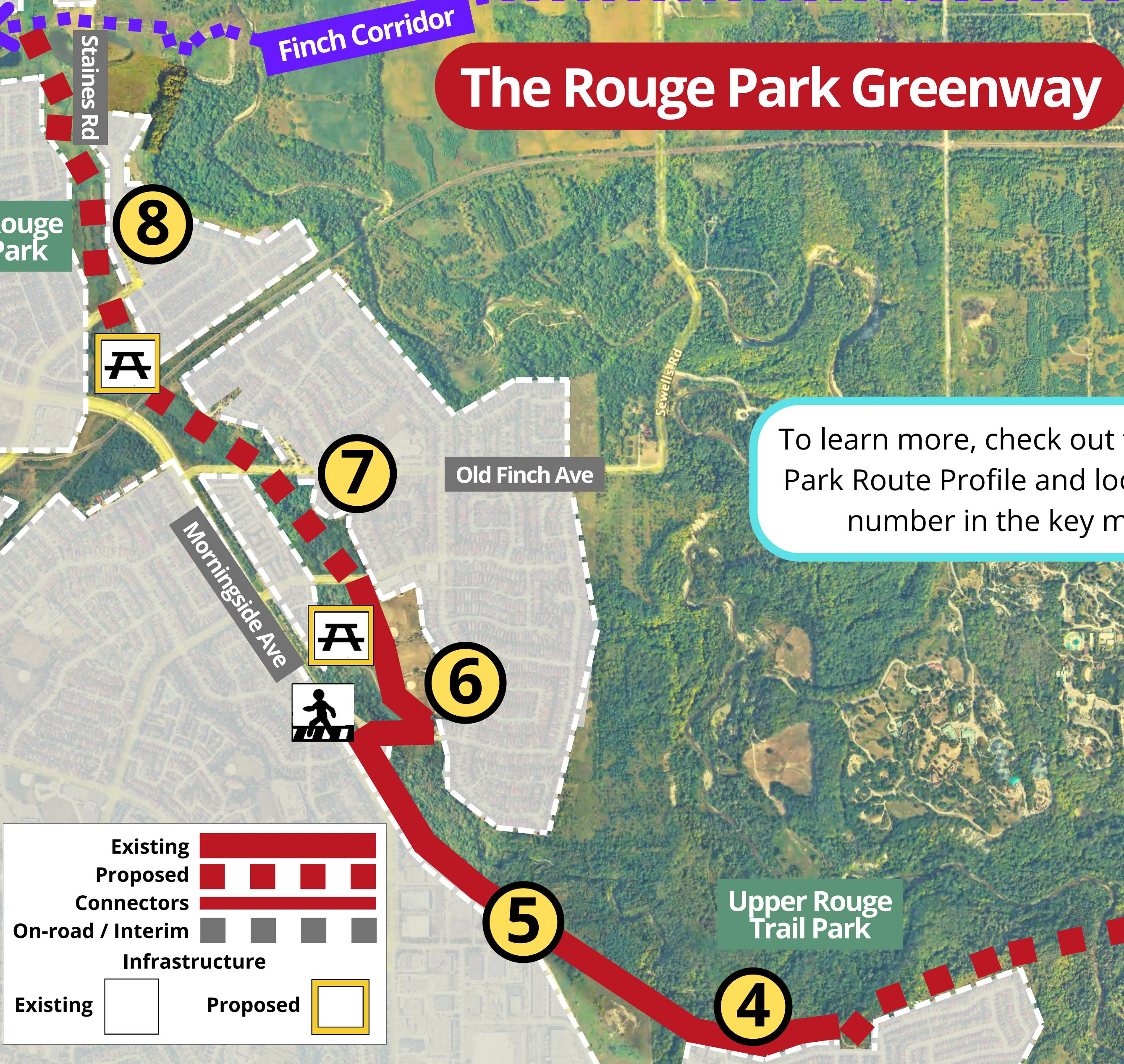
#### Photo by: André Sorensen

### Facing north at Point Rouge Trail Park



Point Rouge Trail Park

Existing





# Plug Hat Rd 🖡

To learn more, check out the Rouge Park Route Profile and look for this number in the key maps.


Little Rouge Creek

Upper Rouge Trail Park



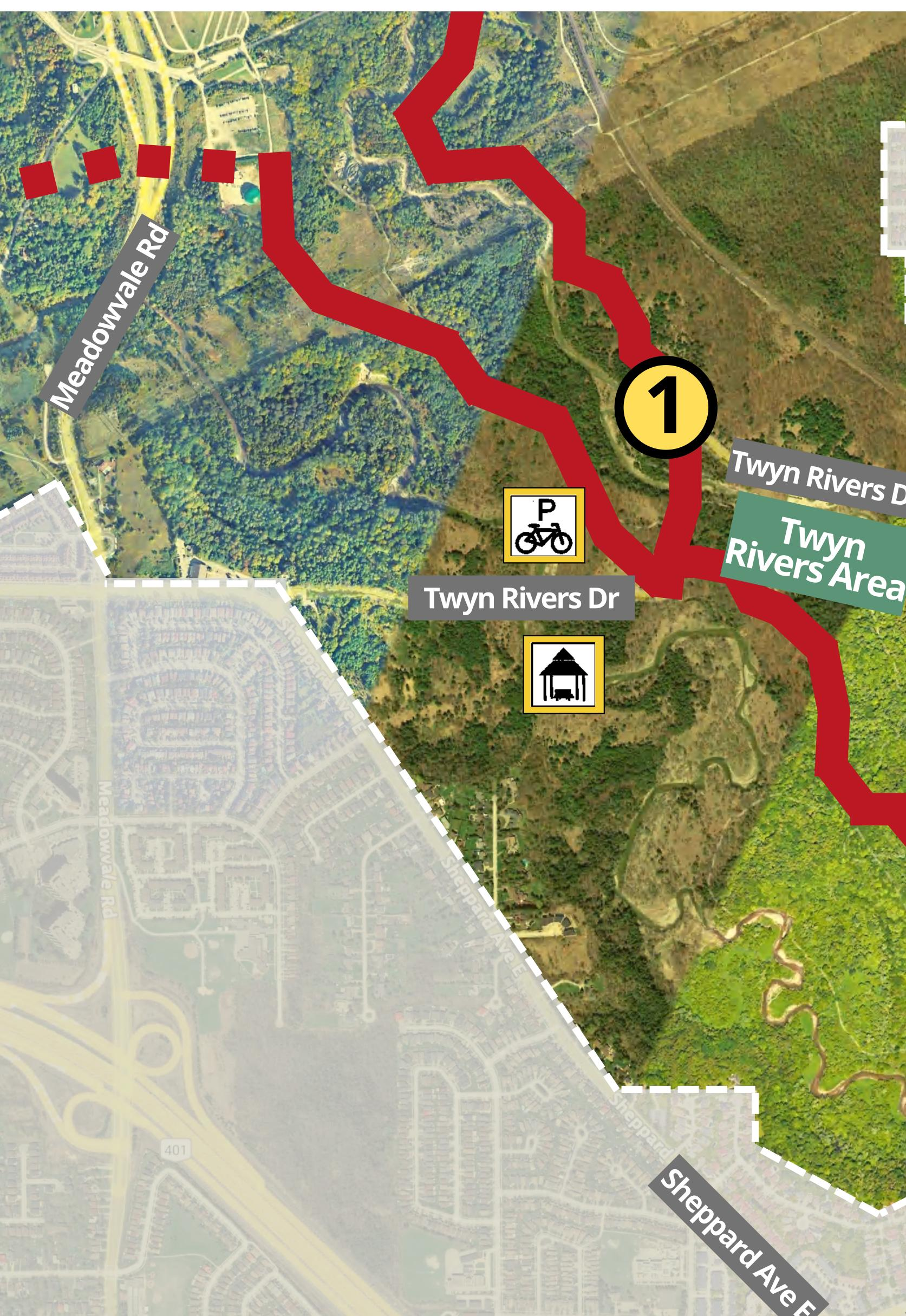
Cedar Trail, which follows the Little Rouge Creek

Continue on next page



Twyn Rivers Park is currently under construction to increase public safety and accessibility.





## **DID YOU KNOW?**

There have been recent black bear sightings in Glen Rouge Park!

Highway 40'



Æ

Æ

Glen Rouge Campground

ATE.

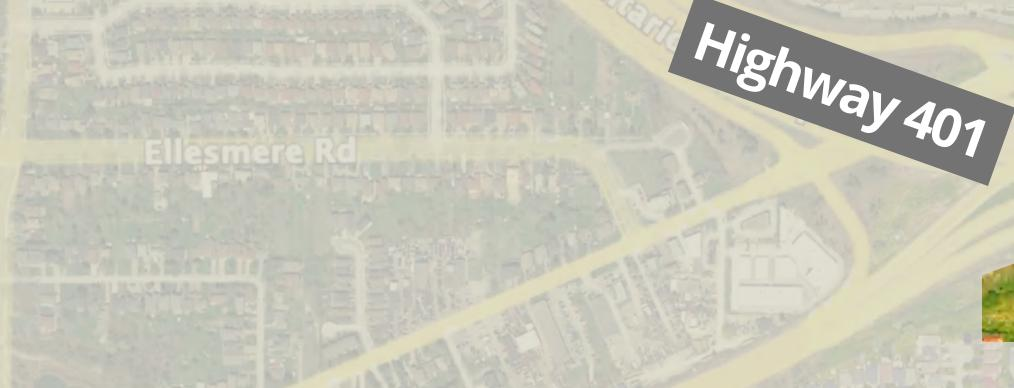
# Glen Rouge Park is the only campgrounds in Toronto.





The railway and shipping businesses at Port Union peaked in 1865 with a permanent population of over 100 residents and as many as 300 on any given business day. The growing community was granted its own post office, which survived until 1934.





East filb creek Trail



Lawrence Ave E


Port Union Waterfront Park

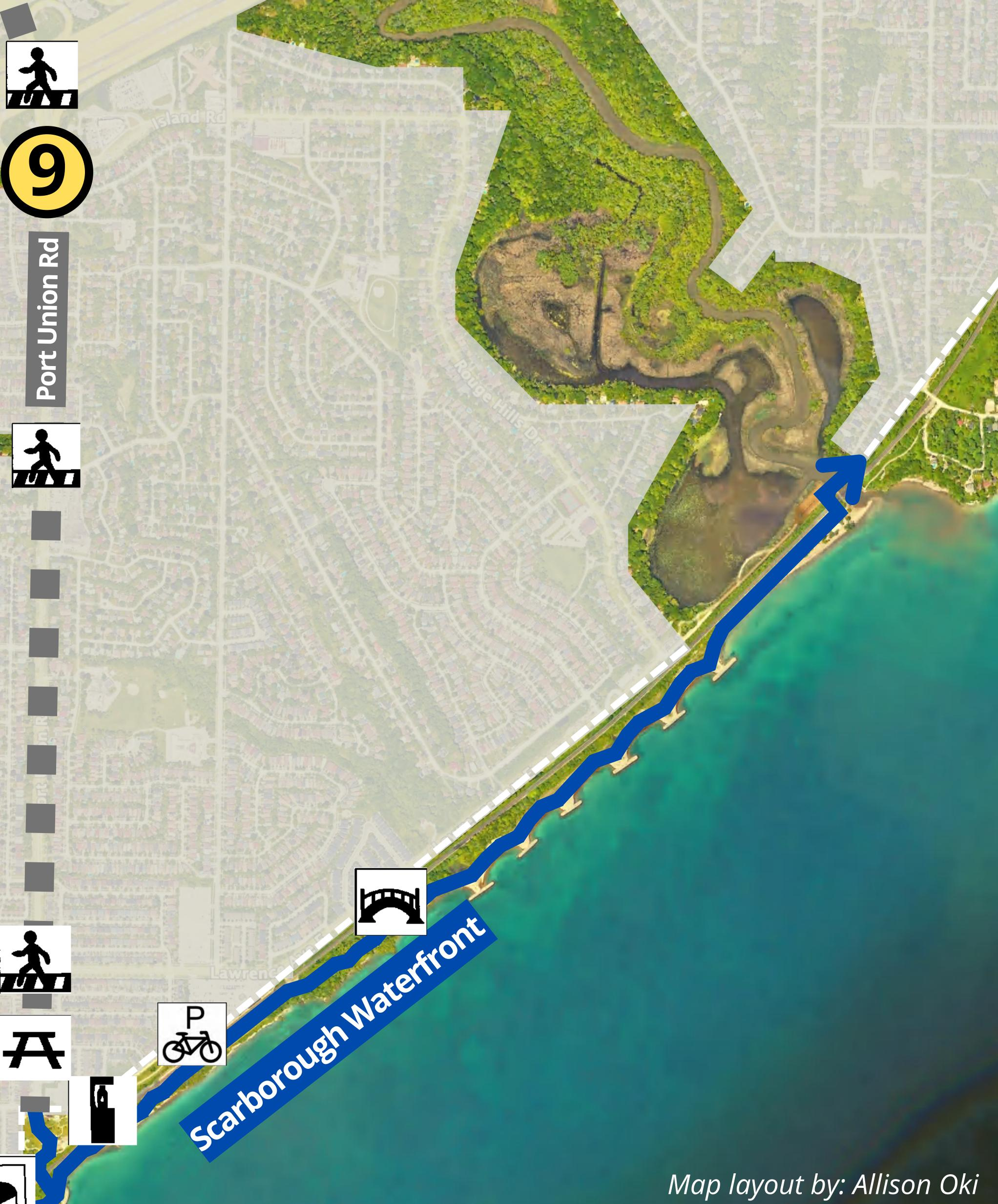














In 2006, the Port Union Waterfront Trail opened. From 1849 to 1895, this was the location of the wharf built by the Scarborough, Pickering and Markham Wharf Company to facilitate Lake Ontario shipping.

Satellite images from: Google Earth